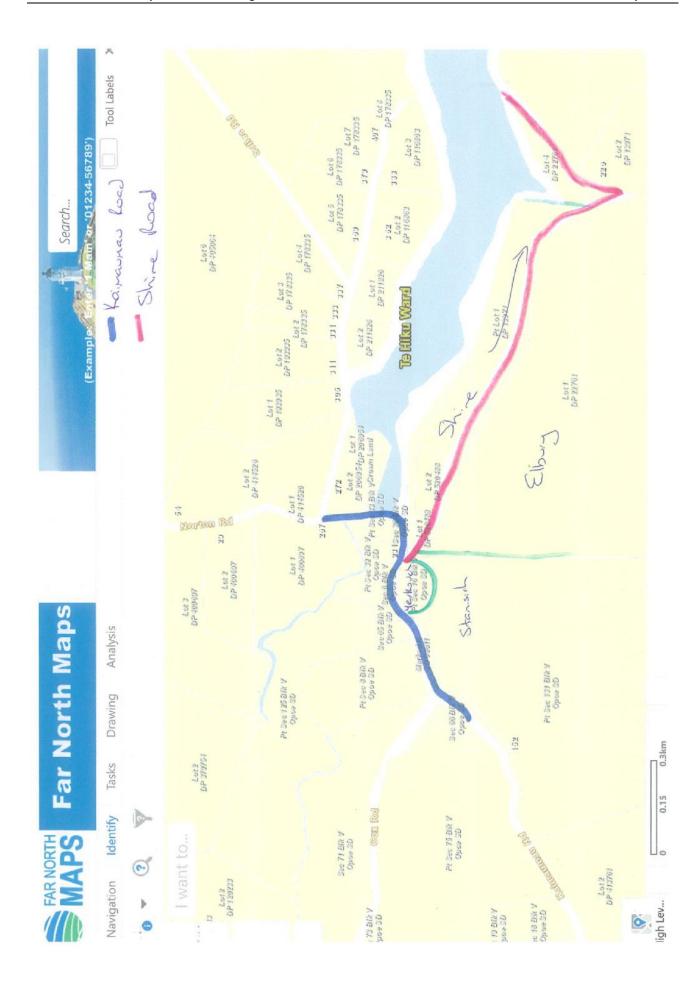


ATTACHMENTS MINUTES

Te Hiku Community Board Meeting 14 July 2020

Table of Contents

| 2 | Public Forum | | | |
|-----|--------------------------------|---|----|--|
| | Attachment 1 | Tabled Document - Sheryl Shine Map of Shine Road | 3 | |
| | Attachment 2 | Tabled Document - Petition Houhora Heads Road walkway | 4 | |
| 7.1 | Chairperson and Member Reports | | | |
| | Attachment 1 | Additional Information for Member Bainbridges Report | 21 | |
| 7.6 | Funding Applications | | | |
| | Attachment 1 | Tabled Document - Tokerau-Whatuwhiwhi Residents and Ratepayers Donation Form | 22 | |
| | Attachment 2 | Tabled Document - Tokerau-Whatawhiwhi Residents and Ratepayers Camera Installation Proposal | 24 | |



Houhora Heads Road Walkway

A Proposal for a New Footpath and Native Walkway

Our Petition to be presented to the Far North District Council 2020

The Houhora Heads Reserve, is a Reserve that is listed on Google maps as a 'Park' yet there is no access to it and it is scrub, no one knows that they can go there.

We propose a Foot path starting at the Camping Ground,on the North side of the road, going straight till it meets with existing reserve, there it will meander thru the reserve instead of following the road. The foot path will meet back up with the road where it becomes straight again, continuing till the end of the road. The path will turn north on the Main Road and carry on till it meets up with the new footpath that stopped at Northwood Ave.

We have had serious accidents and deaths on this road and it is very dangerous to walk, but tourists and locals walk this road every day as it is a dead end road the only place for a recreational road walk is out to the main road. For safety we need a footpath and a footpath that cuts out the dangerous blind comers.

The reserve can have a foot path paved through it, the benefits are.

Safety for walkers being away from the cars on the dangerous blind corners

Using the Reserve that is a space for the community

We propose that Pukenui School Children do annual planting of Native Trees to encourage the Bird life back. We need more public stands of Natives, we have a small amount of Native Birds returning but need to plant food for them, something our town is lacking

Puriri, Kowhai, Karaka, Kawakawa, Cabbage Trees, Mingimingi, Flax, Hebes

Once the trees become bigger we can have Name Plaques to educate on our Native Plantings

- 3 information podiums along the Reserve path with Houhora Heads History to read
- -The 1400s Maori Village on Mt Camel (Tohoraha)
- -First Settlers stories Subritzkys/Wageners
- -Map with info on East Beach and beach walks
- A bench seat to rest







Year round hundreds of locals and tourists walk Houhora Heads Road with no safe footpath.

This Petition will be presented to the Far North District Council to show them that the community and its visiting people support the plan for a proper path and require it for our own safety.

| # | Name | Address | Signature |
|----|---------------------|-----------------------|---------------|
| 1 | Heather M'Birney | HI97 FAR NIK RD | AM BUD |
| 2 | EVE McBirney warnes | | Eve |
| 3 | Rick TAYLOR | Dorgaville | h harlor |
| 4 | Sue TAYLOR | Torganille | Slaper |
| 5 | Keeley Docherty | 6 Tamoriki pl Rolana | 1/21/ |
| 6 | Sava Sana | 7 Scort Aug | Sett |
| 7 | Whakapai Jacherty | 7 Seen 1 Ave Anckland | Mahuta , |
| 8 | · Il Gafres 43 | | Milahun |
| 9 | amy Kernot | Pukenni | cerkend |
| 10 | Petrina Wager | Ph Kengi | B- |
| 11 | Robyn Nattrass | Pukenui | en n |
| 12 | Lesley Martin | Pakenui | (A Montu |
| 13 | Clifton Thomson | Piekanii | LKOV / |
| 14 | Hazel Morray | Event Rd. | april |
| 15 | Berloh Mare | 5377 FN Ragel | ta |
| 16 | Uny Calley | 1490 Inland Rd. | gan |
| 17 | leaded Thousan | 3901 Car Ny Rd | Lo. Thompson. |
| 18 | Debbie Bann | 3901 Far Nth Rol | 26. |
| 19 | Beau Curtis | 23 henderson bay Rd. | Beau " |
| 20 | Charlee Lilly | 23 Henderson Bay Re | 01 11 |

House and a second of the seco

Footpath on the North side of the road till it reaches Reserve then a path is made meandering thru Reserve coming back out onto North side of road till it reaches Far North Road where the footpath turns to carry on North and meet with existing footpath at Northwood. Thankyou for your Help

Year round hundreds of locals and tourists walk Houhora Heads Road with no safe footpath.

This Petition will be presented to the Far North District Council to show them that the community and its visiting people support the plan for a proper path and require it for our own safety.

| Name | Address | Signature |
|-------------------|--|--|
| Tash Walten | 55 Sulents Lon Rd | 12 |
| | | 1198 |
| Be I clarke | | 800 |
| Peser Clarke | 318 Okala Rala Kalar | 12011 |
| Donna Manens: | 1417B South B. Karta | a Darrio |
| Lynda Warington | | 0 0 |
| Stephen Mackey | 206 Carrey Ad 09. | |
| Noville Maheno | 7417B South Rd | affra Legal |
| Which Dooth | 233. Congerpeir Pace Kate | Soll. |
| ainny MARNOO | 63 Ahunoa Rd, Puha | 1 Allot Arrivace |
| Petret Page | 63 Ahuroa Rd Ruho | 1) PS/0000 |
| NOEL SUBNIZKY | 37 AMSHARLOOR HEAR | |
| Barb Hodgion | 110 Foreshore Rd A | mpa Alto |
| Grey Hodgson | 110 JORG SADRE ROLE | Капай С |
| Geraldine Pennell | 388 Kaimanman Rd | Awamin' Stremell, |
| Daves AR | 62 Wareston RC | Howhora porter (|
| NAYNE BUNTVELD. | 10 MUMANUS RD. | HOUHORG (Al) myell |
| CHRISTIAN BUTNESS | 10MMANUSED. | HOLHORA Etsylveta |
| Vicky Kawnsley | 372 Kimberly Rd | Howhord Sollarly |
| Jacqui (hompsol | 137 State Highery 2 | Elwany Thous |
| Howard reads | coming back ou Far North Roa North and mee | ne North side of the road till it reaches path is made meandering thru Reserve at onto North side of road till it reaches d where the footpath turns to carry on the twith existing footpath at Northwood. Thankyou for your Help |
| | Tash Natters Ng Subridgey. Ben Clarke Reser Clarke Donna Mariens Lyn Da Warrington Stephen Markens New Me Markens Now Me Markens Vin Door Page Nova Subarizky Burk Hodgson Geraldine Pennell Darres Axe IVAYNE BURNELD, CHRISTIAN BURNELD Vicky Kawnsley | Tosh Walters 55 Silents Log Rol Mg Bubridsky. Bed Clarke. 318 OKahila Kailang Refer Clarke. 318 OKahila Kailang Refer Clarke. 318 OKahila Kailang Refer Clarke. 318 OKahila Kailang Donna Mariens Tulip South Bo Kanta Lyn da Warington 206 Cames Rol, Man Staphen Marken. 34178 South Rol War Boath. 388 Longoppin Dace Vate Winny likeraboo 63 Ahringa Rol Ruhe Norn Submizky 37 Amshanio 97 llenn Bouth Holdgon. 110 Foreshove Rol R Grey Hoogson. 110 Foreshove Rol R Levaldine Pennell. 388 Kaimanman Rol Darrer & 62 War Krost Rol INAYNE BUNNELD. 10 MMANUS RD. CHRISTIAN BUNNELD. 137 8late Haway 2 Change back of Far North Roa North and mee |



Year round hundreds of locals and tourists walk Houhora Heads Road with no safe footpath.

This Petition will be presented to the Far North District Council to show them that the community and its visiting people support the plan for a proper path and require it for our own safety.

| # | Name | Address | Signature |
|----|------------------|-----------|--|
| 1 | John Stewart | weir pap | Dan |
| 2 | Louise Strong | Walpap | way |
| 3 | Michelle Hammond | Kaitaia | mays lese |
| 4 | Alan Perkinson | Pakerui | |
| 5 | Traced, Model | Heubara | |
| 6 | GUY HEMLING | PULLENUI. | Car |
| 7 | 2 Howing | Puhenu. | Stleurne 0 |
| 8 | NHeming | Pulceni. | Milio. |
| 9 | Koren Herring | Pukeni | Herry |
| 10 | coroly Handerson | Kaitaig | - |
| 11 | Murray Henderson | Kentena | net . |
| 12 | Middle Tarinor | Whangerei | De R |
| 13 | TerryLamb | Pukenni | The state of the s |
| 14 | Chut wagen | Pukening | 700 |
| 15 | Rory Hep? | Pukenni | Rough |
| 16 | Jason Doak. | Pukemui | apoan. |
| 17 | Sheree Wagener | Potenti | 6 / |
| 18 | India Ruddell | Pukenui | IR |
| 19 | Kathy Proctor. | Pokenn | 4 |
| 20 | Maria Man | Pikenij | (Cheviey) |



Footpath on the North side of the road till it reaches Reserve then a path is made meandering thru Reserve coming back out onto North side of road till it reaches Far North Road where the footpath turns to carry on North and meet with existing footpath at Northwood.

Thankyou for your Help

Year round hundreds of locals and tourists walk Houhora Heads Road with no safe footpath.

This Petition will be presented to the Far North District Council to show them that the community and its visiting people support the plan for a proper path and require it for our own safety.

| # | Name | Address | Signature |
|----|-----------------|----------------------|-----------------|
| 1 | KIRI Summers | 134 Big Flat Road. | Ky sine |
| 2 | Helly Riddell | 118 Water for on ARd | Boy |
| 3 | Share Read | 36 State Highway) | See . |
| 4 | Wale hogo | 55 Suante leaf il | walker |
| 5 | CLYDE MASTERS | 48A WATER FRONT | like OI |
| 6 | Craig Doak | Putenui | Collt |
| 7 | Shery! Shine | 231 Kaimura Hd | AD |
| 8 | Kim Shine, | 231 Kamanna Rd | de |
| 9 | Mark Hammond | 401B awaroa Rd | More |
| 10 | Suckeed | 36 Sty Avani | Deod. |
| 11 | Josie Wright | Querry Road ?? | Jw. |
| 12 | Reuben Wart | madry Rocas | aga-post |
| 13 | Will Wright | 77 Quarty road | WOW |
| 14 | Kylee Hamson | 27 Reef View Rol A | hipma d'Allemsa |
| 15 | Aria Reed | 36 Shl Awani | |
| 16 | Lisa Wright | 77 Quarry Rd | Lie Wight |
| 17 | Brydie Harrison | 27 Reef Vein Rd | Albanison U |
| 18 | Travis kimber | 102 Nawhata | |
| 19 | Evan Bird. | Ahipara RDI Kaitan | e Ch |
| 20 | Gaylene Bird | Ahpara RDI Kaita | 6 RI |



Footpath on the North side of the road till it reaches Reserve then a path is made meandering thru Reserve coming back out onto North side of road till it reaches Far North Road where the footpath turns to carry on North and meet with existing footpath at Northwood. Thankyou for your Help

Year round hundreds of locals and tourists walk Houhora Heads Road with no safe footpath.

This Petition will be presented to the Far North District Council to show them that the community and its visiting people support the plan for a proper path and require it for our own safety.

| # | Name | Address | Signature |
|----|------------------|-----------------------------------|----------------|
| 1 | Baib Hall | 1683 Fai North Pd | R-Hall. |
| 2 | Rosie Ireland | Big Flat Road | R. M. Tretanel |
| 3 | Hemorai Minta | Te. Rao | A. Minsty |
| 4 | Jewel Sucick | 1247 Main Rel Te Hapua Aid Kta | Hunch / |
| 5 | Marren Walters | 481 Henderson Bay Rd | hi Walter: |
| 6 | W. J Moms | 27 Fitzgende Rd RDG Palancia | MJMomis. |
| 7 | LISA Fenwick | 2291 Far Nort Rd | he. |
| 8 | Lynn Fenwick | 11 m | h Ish |
| 9 | Diane Stephens | 190 Kakariki Rd | 000 |
| 10 | Les Stephens | 1) | 19). |
| 11 | Beu Wagener | 133 Lamb Rol | BSW. |
| 12 | Lynne Woodward | 3750 Far NorRRd | Low |
| 13 | Laura Nigon | 3750 Far North Rd | Nigh |
| 14 | Adrianne Gemmell | Wholes Road | Ox- Jennell |
| 15 | MITCH RUPA | 20 LAMBIRA | MPapa. |
| 16 | Andrew Spurgean | Wagener Motor Camp | Mys |
| 17 | Steven Berce | 19th Northwood Ale | SK Beyer |
| 18 | Dove Waxefuly | WAGNER MUTOR CAN, | Dy I |
| 19 | Noch Mcbu | Turk valley rd | ARI |
| 20 | Jason Warnes | Tyrk Voyley Rd. | Apom. |

Fundamental Property of the Pr

Footpath on the North side of the road till it reaches Reserve then a path is made meandering thru Reserve coming back out onto North side of road till it reaches Far North Road where the footpath turns to carry on North and meet with existing footpath at Northwood. Thankyou for your Help

Year round hundreds of locals and tourists walk Houhora Heads Road with no safe footpath.

This Petition will be presented to the Far North District Council to show them that the community and its visiting people support the plan for a proper path and require it for our own safety.

| # | Name | Address | Signature |
|-----|-------------------|---------------------|--|
| 1 | Poces Curtis | Henderson Bay K. of | Lozao |
| 2 | mack lurter | 11 101 11 | mark |
| 3 | ARCHIE CHARK | HUKATERE Pa | Wellands |
| 4 | Dava Clark | 11 a | Dlest |
| 5 . | Par Sunta | FN ZON | ALC: |
| 6 | Dubbie Fullam. | Elinganish Dived | Dhulam |
| 7 | Violet Sourish. | Pokeni | Nola Mr. Sauce |
| 8 | margaret matthews | Pekenni | m mathews |
| 9 | Lyn Best. | 9 | J Best |
| 10 | Terrianne Green! | Waterfront Road. | Le de la companya della companya della companya de la companya della companya del |
| 11 | Drophy Hensley. | Dukani ANR. | Depusta |
| 12 | Troy Denison | Howhere | TO |
| 13 | Billie Denigon | Howhora | Boleringh |
| 14 | Laguryn Kennell | Waihava | Recordes. |
| 15 | Heather Coway | Howhor | MA |
| 16 | KOU GOAD | HowHoen | 12 |
| 17 | Kai Goad | Houttora | 4 |
| 18 | Elva Shine | Waiharara | 88:0 |
| 19 | TV18 Shuie | Washaran | With the |
| 20 | In Breder | Kayney | |

House and the second of the se

Footpath on the North side of the road till it reaches Reserve then a path is made meandering thru Reserve coming back out onto North side of road till it reaches Far North Road where the footpath turns to carry on North and meet with existing footpath at Northwood. Thankyou for your Help

Year round hundreds of locals and tourists walk Houhora Heads Road with no safe footpath.

This Petition will be presented to the Far North District Council to show them that the community and its visiting people support the plan for a proper path and require it for our own safety.

| # | Name | Address | Signature |
|----|--------------------|-------------------|---------------|
| 1 | Carol Wagener | Far North Rol | Worsen |
| 2 | 2 Theyers | Frizgeald Road | Relly |
| 3 | Meriem Nordba | For North Rd | Muit |
| 4 | Christian Reterson | Far North Col | atti- |
| 5 | A. H. Bellinghan | Harbour View Rel | Ry Belling La |
| 6 | MIP HOLD | Glerdonie | monghard |
| 7 | Nexa Van Du Sluis | Harbour View Ro | |
| 8 | Ryan Johnson | 2915 Far North Rd | GARIN |
| 9 | Riley Steed | Far North Rd | g- |
| 10 | Kahi Harawira | Ca Waimanoni | HODE |
| 11 | Vanessa Waitai | TE HAPUA | |
| 12 | Gel Wagger | FAR NORTH ROAD | Alder |
| 13 | Rykar Moses | FITZGERALD ROAD | RMores |
| 14 | Valen Theyers | Nutsey Ave | Thypan |
| 15 | David Johnson | Knikotin Rd | elle. |
| 16 | Jermy Subarky | Far North Rd. | (Roubret ? |
| 17 | Grant Foste | Kaitaia | assauce . |
| 18 | Pary ce in Donald | Lautaia | B. W. Donald |
| 19 | Almi Manad | Kaitarà | Abonald. |
| 20 | Rete Hill | For North Pord | Phlis |



Footpath on the North side of the road till it reaches Reserve then a path is made meandering thru Reserve coming back out onto North side of road till it reaches Far North Road where the footpath turns to carry on North and meet with existing footpath at Northwood. Thankyou for your Help

Year round hundreds of locals and tourists walk Houhora Heads Road with no safe footpath.

This Petition will be presented to the Far North District Council to show them that the community and its visiting people support the plan for a proper path and require it for our own safety.

| # | Name | Address | Signature |
|----|-------------------------|--|--|
| 1 | Jo Arthur | 557 Kimberley RD, RD4 Kaitald | granne Atri |
| 2 | Natalie Hay | 373 West Coast Rd RDI Awany 28 Lamb Rd | Mutan. |
| 3 | Hayley Peters | RD4. Howhova | W CON |
| 4 | Michelle Matich | 2128 Whaters Rd, Pakenui | Mogenita |
| 5 | Louise Rogers | 35 Lamb Rd PUKENILI | A C |
| 6 | Shirley Jackson Bradley | Δ. | Sadar Bradley |
| 7 | Claire Cookson | 2/unta horhogh | ado Ro Plum. |
| 8 | Pamela Cox | 4445 Far North Road | If com |
| 9 | Dukie Rasmussen | 60 Whalers RIR. DG | DT for numer. |
| 10 | Sleph Parkois. | FarDoHARD | Socia. |
| 11 | Jadie mcBiny | Far worth Rd | mein. |
| 12 | A. Humay. | 34 A Lamb Rd. | A Muray |
| 13 | MURRAY RUPA | 20 Lamb Rd | Mengey |
| 14 | Victoria Brown | Te Hapua Rd. | v. ng Man |
| 15 | Grances Couver | 25 Mlegered Grace | There |
| 16 | Bryar Crowtor-Ah | raham 32 Potal | is 20 Abrahan |
| 17 | Cath , Nattross | 5180 FOI NINKS | pather |
| 18 | Arby Laisen | 159 Ngatali Rel | Lanour. |
| 19 | Sally Walters | 258 Kimberley Rd | THE STATE OF THE S |
| 20 | Any Mowse | 4133 Far North Rd | Dirth |

Footpath on the North side of the road till it reaches Reserve then a path is made meandering thru Reserve coming back out onto North side of road till it reaches Far North Road where the footpath turns to carry on North and meet with existing footpath at Northwood. Thankyou for your Help

please link you she she

Year round hundreds of locals and tourists walk Houhora Heads Road with no safe footpath.

This Petition will be presented to the Far North District Council to show them that the community and its visiting people support the plan for a proper path and require it for our own safety.

| # | Name | Address | Signature |
|----|---------------------|---------------------------|--------------------|
| 1 | Ulcky Hamas | 214 Howhord Headsk | 19KHalugar- |
| 2 | Share Sintclife | 214 Hanhovareod | |
| 3 | Kelly Partridge | 214 Houra Head | & Startidy |
| 4 | Kilood Rahvi | 214 Howhova Head | k Kinga Rahui |
| 5 | DANE ALLEN | CE | Elles . |
| 6 | Wasili Gontscharon | 214 Hanhora Heads | Wasile Controlarow |
| 7 | KARIN ANDREASSEN | 4 PALM DR KERKE | R KLAND. |
| 8 | Daniel Tischbier | 101 A Vandrah Fol | 7 Familler |
| 9 | Kay horten | 3047 Far North Ros | C. 4. |
| 10 | Frank Cookhe. | 11 11 11 | 4. Josephy |
| 11 | LAURENCE | 214 HOWHERA | No. |
| 12 | Richard Langhan. | R.O.1 Ham. Hom | Votrafin . |
| 13 | Kery Blucher | 174 B Howhera Heads P | |
| 14 | Brett Blucher | ii vi | BRB |
| 15 | Aart Voogmans | Mar Bosstreet 16 Uder the | kherlands A |
| 16 | Lowaine Seekup | 65 Maraetai Heights Ro | Maraetai II. |
| 17 | Sylvia Reisondoefer | | |
| 18 | Camen Mc Covoly | | Sets. |
| 19 | J | | -/// |
| 20 | | | |



Footpath on the North side of the road till it reaches Reserve then a path is made meandering thru Reserve coming back out onto North side of road till it reaches Far North Road where the footpath turns to carry on North and meet with existing footpath at Northwood. Thankyou for your Help

Year round hundreds of locals and tourists walk Houhora Heads Road with no safe footpath.

This Petition will be presented to the Far North District Council to show them that the community and its visiting people support the plan for a proper path and require it for our own safety.

| # | Name | Address | Signature |
|----|------------------------|----------------------------|------------------|
| 1 | ROSE TURNER | 4505 Far Note Rd | 1 2 to 1 2 |
| 2 | Viv Vander Stuis | 2 Howhora Hoads Ro | 1 Ooo Das Do Sur |
| 3 | Rupert Gata | 7 Waters de way | 100 |
| 4 | Anota Gates | 7 Watersode Way | Aug |
| 5 | BRUCE ASILEW. | 4037 FAR NORTH Rd. | B. Rev |
| 6 | Karina Millot. | 4037 For North Rd. | ju. sut. |
| 7 | Chloe Ludlow | 34 Lamb Road | Phalas- |
| 8 | Ben Kennedy | 34 Lamb Road | fully the |
| 9 | Smethe Hepi | 35 Howbar View & | D'ABAR! |
| 10 | B STRATTON | 22B "KDH" " | KOO |
| 11 | ROSS DE RIDDER | 3901E MAIN RD. PUKENOI. | W. |
| 12 | T DEVERALL | 4238 FAR NORTH ROAD | THE SOUND |
| 13 | FRANK ROFITGEN | STAUPO CRES, 5026 PARIFINA | A Sulf |
| 14 | Rachael Udy | Kinberley Road | OR Why |
| 15 | Ellis Udy | Kimberley Road | le ada |
| 16 | Denise Carich-Pollbett | For NHL Rd 480SB | Q. Covel. |
| 17 | | | |
| 18 | | 4 | |
| 19 | | | ~ |
| 20 | | | |



Footpath on the North side of the road till it reaches Reserve then a path is made meandering thru Reserve coming back out onto North side of road till it reaches Far North Road where the footpath turns to carry on North and meet with existing footpath at Northwood. Thankyou for your Help

Year round hundreds of locals and tourists walk Houhora Heads Road with no safe footpath.

This Petition will be presented to the Far North District Council to show them that the community and its visiting people support the plan for a proper path and require it for our own safety.

| # | Name | Address | Signature |
|----|--------------------|-----------------------|--|
| 1 | Moiva KOPUS | 17 Matilda Place | De la |
| 2 | Logan Cong | 5/20 went count | hagely lower |
| 3 | Moderne Sexton | 1 Matai Waga | o took |
| 4 | Rachele Craig | S12a west coastrol | Radele and |
| 5 | Lara Urlich | 931 fisher riley road | Lord |
| 6 | Miko Rogers | 3 Allen Bell Drive | L. |
| 7 | Christopher Silich | 1 Mateir, Warpap | Cont |
| 8 | Jostine Selin | 1 Mater Wripap | Shield |
| 9 | LEON O'LONGOR | 98BMATTHEN'S AVE | |
| 10 | Thomas Rogers | El Mabilda fla | They, |
| 11 | Michelle Rogers | 19B Matilda Place | M. Ry |
| 12 | Wikitoria Rogers | 19 B Matilda Place | A Company of the Comp |
| 13 | Floss Rogers | 18 Matildaplace | 11/25C/85- |
| 14 | Snaun Veza | 18 Matilda Place | Siler |
| 15 | Frank Robert | 16 Aller bell dus | 166 |
| 16 | | | J |
| 17 | | \ | |
| 18 | | | |
| 19 | | 1.5 | |
| 20 | | | |



Footpath on the North side of the road till it reaches Reserve then a path is made meandering thru Reserve coming back out onto North side of road till it reaches Far North Road where the footpath turns to carry on North and meet with existing footpath at Northwood. Thankyou for your Help

Year round hundreds of locals and tourists walk Houhora Heads Road with no safe footpath.

This Petition will be presented to the Far North District Council to show them that the community and its visiting people support the plan for a proper path and require it for our own safety.

| # | Name | Address | Signature |
|----|-----------------|-----------|---------------|
| 1 | KYLE WAGENER | NGATAKI | M |
| 2 | Kelly Edwards | Ngataki | V & S |
| 3 | Russell Wagener | Publici . | Kulganas! |
| 4 | Linda Wagener | 1 11 | LI Witnesser. |
| 5 | Frong Kebely | Pukenui | Skhuln |
| 6 | Michaela Jerken | Pukenni | When () |
| 7 | Sylvia Mathews | fiterii | La Mallhors |
| 8 | Ena Edwards | Jakoni 1 | Edwards. |
| 9 | Clern Edward | Dukenni | VEUS, ente, |
| 10 | | 7 | |
| 11 | 1 | | |
| 12 | | | |
| 13 | | | |
| 14 | | | |
| 15 | | | |
| 16 | | | |
| 17 | | | |
| 18 | | | |
| 19 | | | |
| 20 | | | |



Footpath on the North side of the road till it reaches Reserve then a path is made meandering thru Reserve coming back out onto North side of road till it reaches Far North Road where the footpath turns to carry on North and meet with existing footpath at Northwood. Thankyou for your Help

Year round hundreds of locals and tourists walk Houhora Heads Road with no safe footpath.

This Petition will be presented to the Far North District Council to show them that the community and its visiting people support the plan for a proper path and require it for our own safety.

| # | Name | Address | Signature |
|----|------------------------------|--------------------|------------|
| 1 | Angela Berrant | 4815f Fax NorthKI | 1 Maylen |
| 2 | Daniel Bezzant | Li ii | 1) Below |
| 3 | Shelly Hagve | 4535 Fax Moth Rd | Shellstage |
| 4 | Tama Papera | 213 Port marsden | Parel 1 |
| 5 | Tyla 3 uchrell | 213 port marsden | Tyla |
| 6 | Nikk: Buchnell | 213 port marsdon | Nikki |
| 7 | Mere Shearer. | 14 Harbour View Rd | No Si |
| 8 | Mere Shearer. Mitch Rupa. | Lambs Rd | MR. |
| 9 | | | 1 |
| 10 | | | |
| 11 | | | |
| 12 | | | |
| 13 | | | |
| 14 | | | 27 |
| 15 | | | |
| 16 | = 1 = | | |
| 17 | | | |
| 18 | | | |
| 19 | | | |
| 20 | | 11 | |



Footpath on the North side of the road till it reaches Reserve then a path is made meandering thru Reserve coming back out onto North side of road till it reaches Far North Road where the footpath turns to carry on North and meet with existing footpath at Northwood. Thankyou for your Help

Year round hundreds of locals and tourists walk Houhora Heads Road with no safe footpath.

This Petition will be presented to the Far North District Council to show them that the community and its visiting people support the plan for a proper path and require it for our own safety.

| # | Name | Address | Signature // |
|----|---|--------------------|--------------|
| 1 | Robert Hale | 212 Whaless rd. | 1 akul |
| 2 | Robert Hale Guy Jacobsen Exym Jene Jocobsen | 119 Water front Rd | 1 Decem |
| 3 | ERYN IPAR DOOLGE | (1) | VET Joseph |
| 4 | | | G |
| 5 | | | |
| 6 | | | |
| 7 | | | |
| 8 | | | |
| 9 | | | |
| 10 | | | |
| 11 | | | |
| 12 | | | |
| 13 | | | |
| 14 | | | |
| 15 | | | |
| 16 | | | |
| 17 | | | |
| 18 | | | |
| 19 | | | |
| 20 | | | |



Footpath on the North side of the road till it reaches Reserve then a path is made meandering thru Reserve coming back out onto North side of road till it reaches Far North Road where the footpath turns to carry on North and meet with existing footpath at Northwood. Thankyou for your Help

Sheryl,

Thanks for that. I've read your report and there are a couple of points to note that supersede what I said in my June 16th, email that you've included.

Most importantly, advice from several sources was that obtaining support from local lwi (i.e. Ngati Ruaiti based at Waiaua with Rere Moana Renata as the senior elder) is best handled from a 'bottom up' approach; i.e. us meeting with them rather than them hearing of this initiative from Council. James Robertson from Heritage NZ is assisting in this regard as he (and also his friend my neighbour Jan Ferguson) knows the key Maori people personally. So consequently an informal Hui has been tentatively agreed to at Rere Moana's home, possibly before the end of July. Sandra HeiHei would attend and also one other (I think David Henare from Waimahana Bay). My wife Zejia, Jan Ferguson, James Robertson and myself would attend. James indicates from his initial discussions with at least Sandra that we should be well received. So given this, I'd suggest you mention in general terms this local hui intention and hence 'rescind' the suggestion in my email where I suggest it might be more appropriate for FNDC to initiate Iwi consultation.

Secondly, When James Robinson visited the site he identified the wattle trees on the Pa as the major cause for concern from an archaeological perspective. They grow extremely large extremely quickly and are prone to fall over resulting in their roots disturbing the archaeological surface features (trenches and kumara pits etc) and we saw examples of exactly that. The attached document relates; particularly see Fig 1 on page 3.

Also he suggested the preferable sustainable 'land form' result of any vegetation management plan would see the Pa site itself (i.e. the uppermost part of the mountain) in grass, occasionally mown, and native vegetation on the lower slopes. That way the terracing will be visible from afar as it was in the mid 1990s per the attached photo i.e. to regain the Pa's former proud form. For the non Pa part of the reserve, the areas that are largely grass + weeds to be reverted to grazed or mown pasture and the rest to regenerating native bush. This is essentially what the Rangikapiti management plan that DOC and lwi have supported is resulting in for that reserve. James also indicated that heavy machinery may be acceptable if managed appropriately (e.g. rubber tracked diggers) to facilitate remedial work e.g. mulching the wattle trees and other invasives and for long term management e.g. tractor mowing the flat terraced surfaces as per Rangikapiti and other such sites.

Personally what I see as the near term priority (subject to lwi support) is to have the FNDC fund a <u>vegetation management plan for the RRR</u>. Who actually undertakes the recommended actions from such a plan would be a separate question, but likely be a combination of volunteer groups (as per Friends of Rangikapiti) for the less sensitive non Pa areas and FNDC (or DOC if ownership was to revert to the Crown) for the archeologically and culturally sensitive Pa site itself (again as per Rangikapiti which Doc is currently responsible for in consultation with lwi).



YOU ASKED FOR THEM (Security Cameras)

*Residents & Ratepayers

"According to Police records there are an average of 2 burglaries per week in the Tokerau/Whatuwhiwhi area."

"NOW WE HAVE A PLAN, AND A PROJECT"

monitored by the Kaitaia Police station. This will provide up to 16 security cameras throughout our area, linked to a central digital centre and

The project would be delivered in 4 stages, each dependant on funds being available.

- Stage 1 Control centre and Infrastructure to the Kaitaia police station Camera's – Matai Bay Rd, Inland Rd & Tokerau Beach Rd Intersection
- Stage 2 Camera's Inland Road
- Stage 3 Camera's Tokerau Beach Road & Melissa Place
- Stage 4 Camera's Doubtless Bay Drive

HELP US TO HELP YOU TO PROVIDE A SAFE AND SECURE ENVIRONMENT

PLEASE MAKE YOUR DONATION NOW TO: Tokerau Beach & Whatuwhiwhi Ratepayers Assoc - CCTV

Bank A/c: 12-3096-0082138-56

Ref: CCTV & Name

Email: cctvkarikari@gmail.com



"DID YOU KNOW"

- The Karikari Peninsula has had 450 reported dishonesty occurrences in the last 4 years!
- Burglary and theft made up 199 of these crimes.
- That's an average of 2 burglaries and thefts per week, in our community.

"IT'S TIME TO DO SOMETHING ABOUT IT"

| Reported dishonesty occurrences in Karikari Peninsula | 2010 | 2011 | 2012 | 2013 | 2014 | 2015 | 2016 | 2017 | 2018 | 2019 |
|---|------|------|------|------|------|------|------|------|------|------|
| BURGLARY | o | 12 | 25 | 31 | 29 | 31 | 39 | 37 | 37 | 30 |
| CAR CONVERSION | - | 22 | 4 | 2 | 4 | 9 | 10 | 12 | 12 | 60 |
| THEFT | - | 5 | 12 | 13 | 20 | 14 | 15 | 16 | 14 | 7- |
| Unique Occurrences | 11 | 25 | 40 | 45 | 20 | 47 | 56 | 99 | 59 | 43 |

| l | |
|---|---|
| | |
| | |
| | Dear Sir / Madam Date: |
| | From the documents attached you will see that the local Residents and Rate-Payers have collectively decided that the high level of criminal offending in the Karikari Peninsular area needs to be addressed. Criminal offending (primarily residential burglaries) has reached a level where many of the residents feel unsafe in their own homes. |
| | After discussion and consultation with Security Agencies and Police there was a strong recommendation to implement a community CCTV camera system as a Crime Prevention initiative and to assist enforcement agencies (The Police) in the apprehension of persons responsible for criminal offending in the area. In other areas, the installation of CCTV surveillance systems has proven to be an effective crime prevention tool and resulted in significant reductions in rates of offending. |
| | Community CCTV systems are particularly affective in recording vehicle movements and in the case of this proposal, it is intended that they have potential to be monitored from Kaitaia Police Station and reviewed by Police should crime occur. |
| | To be of most value, the cameras need to be strategically located so as to capture vehicle traffic entering and leaving vulnerable residential areas (often referred to as crime corridors). |
| | An area assessment by a CCTV professional and Police has identified that existing street light poles offer ideal locations for some of the CCTV cameras to be situated. |
| | This also offers the ability for the cameras to draw their minimal power requirements from an adjacent source. |
| L | The weight and size of the proposed CCTV cameras is such that they are unlikely to be any more structurally onerous than the existing Civil Defence alarm systems installed in the area. |
| | During previous attempts at consultation in relation to the proposed installation, we have been advised by Far North District Council staff that the use of a CCTV surveillance system for crime prevention does not comply with the Privacy Act. |
| | Having reviewed both the Privacy Act 1993 and the Search and Surveillance Act 2012, we have been unable to identify any indication that the visual recording of activities in a public place for lawful purpose (law enforcement) is in breach of either act. |
| L | It is intended that the images and recordings obtained by the CCTV surveillance system is only accessible by a member or representative of the Police, a designated system administrator and maintenance technician (for maintenance purposes only). |
| L | We believe that with the aim of creating a safer and healthier community, it is in the interest of the Far North District Council to support and assist the residents and rate-payers in the Karikari area to progress this crime prevention initiative. |
| L | (Quote from the FNDC flyer Oct 2019) "Creating Great Places" and "Supporting our people" |
| | Tokerau and Whatuwhiwhi ratepayers Association – CCTV Project team |
| | |
| | |

Tokerau Beach - Whatuwhiwhi Ratepayers Association CCTV Camera System Installation Proposal to the Far North District Council October 2019 Table of Contents: A: Presentation agenda document

- B: Proposal Report
 - 1-- Purpose summary
 - 2-- WHY
 - 3 Background
 - 4-- Installation context
 - 5-- Installation logistics
 - 6-- Monitoring requirements
 - 7-- Budget analysis
 - 8-- Funding make up requested
 - 1. Case Study example 27 September 2019 letter from J Wright Constable Kaeo NZ Police
 - 2. NZ Police Head Office Reported Dishonesty occurrences in Karikari Peninsula from 2010-
 - 3. Location of Street Light Poles proposed for Cameras

 - 5. Access Agreement
 - 6. Privacy and CCTV Guidelines
 - 7. Monitoring Proposal
 - 8. FNDC RFS:3958982
 - 9. Northland CCTV Proposal
 - 10. Minutes of local ratepayers meeting

Tokerau Beach – Whatuwhiwhi Ratepayers Association CCTV Camera System Installation Proposal to the Far North District Council October 1-The Purpose: This is driven by the fact the local area has a documented history of burglaries and other crime with no evidence of improvement. This concerned group of rate payers consider it has a duty of care to help the local constitute ensure that this community is working together to create a safe environment and prevent further victimisation. This constituency is made up of many elderly local residents and the balance of holiday makers. We want to help ensure residents feel safe in their local community and holiday makers are attracted to the area both from an investment and choice of holiday location providing revenue into the wider community especially over summer months. WHY: 450 reported dishonesty occurrences have taken place in the Karikari Peninsula in the last 4 Burglary and theft made up 199 of these occurrences 2--Background: The scale of this problem is that the Tokerau Beach - Whatuwhiwhi area has been negatively impacted by 280 Burglaries in the last 10 years. Excluding non-reported incidents A Community meeting was held on 19th February 2018 to establish a Tokerau Beach -Whatuwhiwhi committee to investigate and qualify the needs to install a CCTV camera system. On the 20th August the TBW RPA agreed to accept the responsibility to further this process The consultation process: is working with key stakeholders: Local community – Rate payer's meetings Neighbourhood Watch -Local businesses- Urlich Contracting, Bay-View Services, Far North Dive, Allied Petroleum, Tuatua Tavern and Top 10 Holiday Park Insurance company NZ Police Kaitaia, Kaeo

From the above process an interim management group has been established consisting of Evan MacKay, Julie Graydon and Gill Oien.

To date this group has undertaken four separate proposals from experience contractors to provide a suitable system to achieve the needs of this project.

This committee has also liaised with FNDC (Aaron Reilly) to understand the requirements of installing a system such as this to meet current compliance regulations

3--Context to the recommended CCTV Camera installation:

There are many stories of negatively impacted residence and holiday makers as a result of burglaries in the area.

We have confirmation from a local insurance company for claims made from June 2014 to June 2019 – this confirmed that \$115,103 has been paid out during this time.

It is also noted for house hold residential and lifestyle claims this is \$35,759 over the same period.

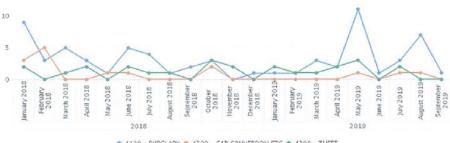
NZ Police information provided by Alasdair Macmillan

Alasdair.Macmillan@police.govt.nz

Senior Sergeant 5966 | Coordinator: Community Policing National Prevention Centre | New Zealand Police

| Reported dishonesty occurrences in Karikari Peninsula | 2010 | 2011 | 2012 | 2013 | 2014 | 2015 | 2016 | 2017 | 2018 | 2019 |
|---|------|------|------|------|------|------|------|------|------|------|
| BURGLARY | 9 | 12 | 25 | 31 | 29 | 31 | 39 | 37 | 37 | 30 |
| CAR CONVERSION | 1 | 5 | 4 | 2 | 4 | 6 | 10 | 12 | 12 | 3 |
| THEFT | 1 | 13 | 12 | 13 | 20 | 14 | 15 | 16 | 14 | 11 |
| Unique Occurrences | 11 | 25 | 40 | 45 | 50 | 47 | 56 | 56 | 59 | 43 |

Occurrences by Year of Occurrence Start Date / Month of Occurrence Start Date / Class Code & Description



4100 - BURGLARY
 4200 - CAR CONVERSION ETC
 4300 - THEFT

Evidence has shown that the installation of a CCTV camera system has a profound reduction in theft and also helps Police identify those suspected to be involved in this criminal activity please refer to examples in the Taupo Bay case study.

The Local Kaitaia Police have also supported this proposal as it will allow new monitoring ability of the area and quicker response times to incidents.

4--Installation logistics:

A total of 16 Cameras are recommended and these could be mounted on existing street light poles similar to the Tsunami alarms. These are wifi linked and diverge to a centralised hub. Viewing and monitoring of the live feed can then be accessed from the Kaitaia Police Station. The Monitoring of the cameras is an existing function within the Kaitaia Police station currently focusing on the business district.

Hence the addition of these cameras could be monitored using the current resources and this cost will be an additional charge.

Camera installation is recommended to cover the following 3 main areas:

- 1. Simon Urlich Area
- 2. Virtue Crescent Area
- 3. Whatuwhiwhi Area.
- These are the main residential concentration areas
- . The main road into the area is covered
- The 3 main access points to the beach are Melissa Place, Virtue Crescent and Tokerau Beach North Reserve.

In order to comply with the requirements of the privacy act appropriate signage would need to be installed.

5--Monitoring Requirements:

A data link will be provided from the central hub to the Kaitaia Police station and monitored by the staff engaged to manage this function

6--Quotation process:

The average of the four quotes obtained is \$70,000 + GST

Includes installation and commissioning of the 10 cameras on existing street light poles, connecting a central hub to the Kaitaia police station.

7--Budget Analysis:

- \$ Establishment installation
- \$ Consents/permits

| Business name | Value | Comments |
|--------------------------|--------|----------|
| United Security Services | \$113K | |
| Leamy CCTV | \$48K | |
| Nutsford Elect | \$64k | |
| Northland CCTV | \$50K | |
| Total average cost | \$70K | |

Maintenance Costs

| Cost item | Value | Comments |
|-------------------------|--------------|-------------------------|
| Power | \$384.00 pa | \$2.00/month per camera |
| Data Connection | \$500.00 | Will depend on usage |
| Repairs and maintenance | \$1000.00 pa | |
| Monitoring | \$1500.00 pa | Will depend on usage |
| Total | \$3,384.00 | |

8--Funding Make Up Requested:

FNDC Contribution is requested as follows:

Installation support:

- To utilise the existing Street light poles to allow the mounting of the cameras
- · These existing poles would then provide the electrical connections and power supply.
- · Minimal trenching would be required to connect to existing power plinths

Capital Funding:

Targeted rate sought to pay for installation and purchase costs.

- It is estimated that there are circa 1000 local residence at \$70,000 installation package costs this would be \$70.00/ resident
- Grant applications
- Community fundraising
- Donations (received as of 12-10-19 \$20k)





5 December 2019

Dear Sean Ryder

Thank you for contacting me to look at an alternative way of working together to make Taipa the safest community it can be and to prevent further victimisation.

One such tool for this objective is setting up community cameras. There are numerous types of cameras ranging in cost. The one I recommend is a camera with plate capturing capabilities or Automatic Number Plate Recognition (ANPR), as shown in the photo below which shows the differences between an ANPR camera and a normal camera, both taken at night.



Placement

Ideal position would be one camera facing either way on the Taipa bridge. It will capture the front of the vehicle, compared to capturing the back of the vehicle which would be blocked if the vehicle is towing a trailer, boat, etc.

Things to consider when placing is, what it is going to be like during different times of the day, accessibility to power or internet access. This depends on property owners, service providers will be able to recommended ideal location.

Cost

I have contacted the service advisors, who state that prices range and have offered to meet in person to discuss options further. There are three security providers in the area that currently have set similar systems up in the Kaeo

Kaeo Police Station

Leigh Street, P O Box 53, Kaeo 0478 Telephone: 09 405 0147 www.police.govt.nz





community. Average cost for an ANPR camera and receiver is approximately \$10,000, additional cameras can be added to the system in the future.

The location using the internet access will need to have a fixed i.p. address to remote access into the cameras through the internet. It is a matter of checking with the internet service provider. You can change your internet access to a fixed i.p. address at an estimated \$10 per month cost

The current providers in the area, in no particular order are:

- Paul Todd
 021 308 887
 Paultodd1@outlook.com
- CCTV Northland 027 953 4160 matthew@northlandcctv.co.nz
- United Security
 Doug Shearer
 09 9295966
 021 351992
 sales@unitedsecurityservices.nz

I have attached a list of contacts who have had ANPR cameras installed;

Pete Shemb 021 100 0804, manager of the Whangaroa Marina. He has taken a lead role in establishing ANPR cameras in Whangaroa and Totara North area. He will be able to give you advice on different service providers, ongoing maintenance and cost.

Hillary Sheard 021 917 234, who has an ANPR camera set up on her private property, which is run off her power. Hillary has said that she has not noticed an increase on her monthly power bill.

Storage

A secure location is required to house the receiver, this is the size of a normal DVD and would fit in most cupboards. The advantage of having it connected to the internet, is so that Police can have access 24/7, should a crime occur.

Who has Access

Only the service provider and Police will have a username and password. This protects everyone's privacy and stops any conflict within the community of a 'big brother' type surveillance.

Kaeo Police Station

Leigh Street, P O Box 53, Kaeo 0478 Telephone: 09 405 0147 www.police.govt.nz



Privacy Act Requirements for operating CCTV cameras in a residential area can

https://neighbourhoodsupport.co.nz/resources/guidelines-for-operating-crimeprevention-cameras-in-residential-areas/

An outline of these requirements are;

Putting a sign up warning people that they are entering a CCTV surveillance area. I would recommend this be installed around the bridge. This also acts as a prevention tool for suspicious people coming into the area.

A permeant notice put on the local noticeboard advising of the reasons for the camera, who to contact and who is in charge of them.

A notice to all households in the area advising about CCTV, this can be done through the local post worker for distribution.

Where to start

Police and Taipa residents meet at a community meeting held every three months. It is through this forum that I am able to share positive results of crime in the community.

These meetings are also focused on upskilling, for example who to contact in a period of high crime and where the community can set up mobile patrols at certain hours.

Results

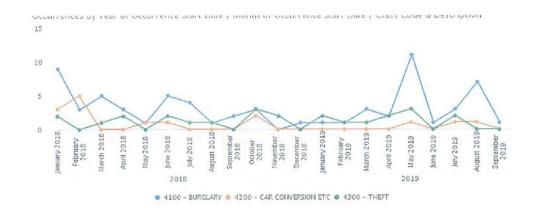
1. In July 2018 a female in Kerikeri had lost her wallet at the Kerikeri supermarket. The offender has found the wallet and gone on a shopping spree with her PayWave, starting in Kaeo.

The offender has parked in the middle of town and walked to the GAS station. Through using an ANPR camera in Kaeo, I was able to get his licence plate number. The vehicle was registered to him and I was able to call him. Feeling guilty, he has dropped the wallet with all the cards in it at the Kaeo Police Station that afternoon and repaid all the money the following day. He has since been convicted in the Kaikohe District Court.

2. During September/October 2018 there were over 20 incidents in the Whangaroa and Kerikeri area, which involved vehicles being broken into, vehicles stolen, ram raids and vehicles set alight. Through security

Kaeo Police Station

Leigh Street, P O Box 53, Kaeo 0478 Telephone: 09 405 0147 www.police.govt.nz



Reported Dishonesty occurrences in Karikari Peninsula from 2010-2019

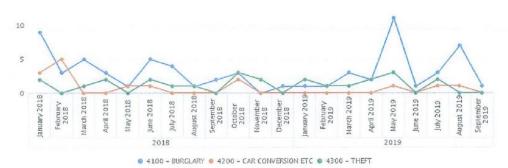
Alasdair MACMILLAN

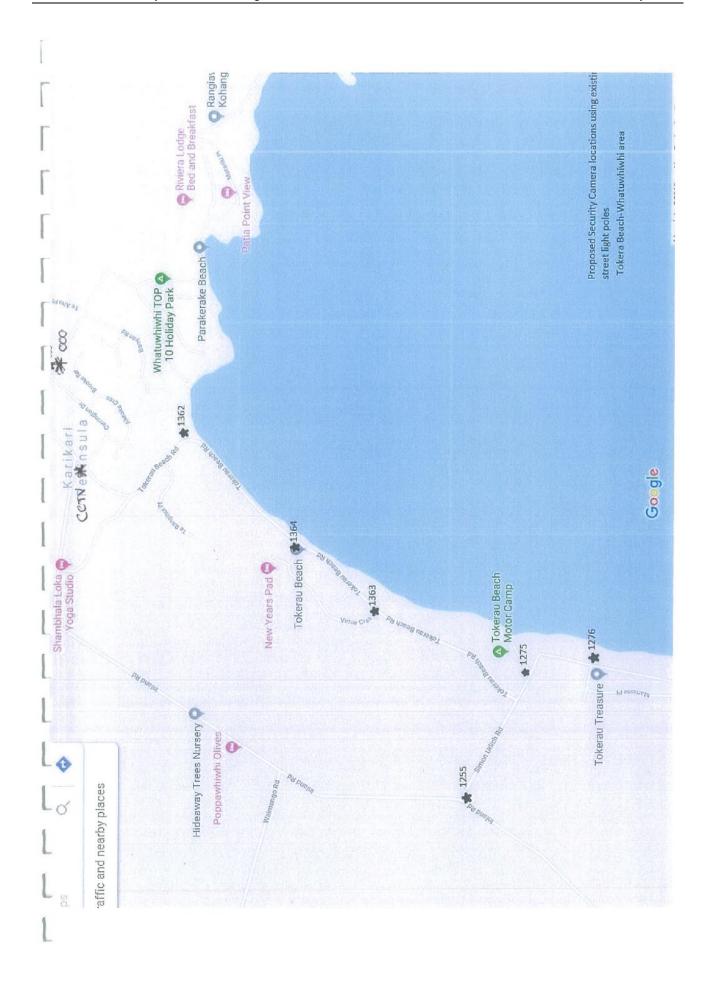
Senior Sergeant 5966 | Coordinator: Community Policing
National Prevention Centre | New Zealand Police
P +64 4 2125201 | M +64 21 190 9593 | E alasdair.macmillan@police.govt.nz
Police National Headquarters, 180 Molesworth Street, Thorndon, PO Box 3017, Wellington 6140

Safer Communities Together

| Reported dishonesty occurrences in Karikari Peninsula | 2010 | 2011 | 2012 | 2013 | 2014 | 2015 | 2016 | 2017 | 2018 | 2019 |
|---|------|------|------|------|------|------|------|------|------|------|
| BURGLARY | 9 | 12 | 25 | 31 | 29 | 31 | 39 | 37 | 37 | 30 |
| CAR CONVERSION | 1 | 5 | 4 | 2 | 4 | 6 | 10 | 12 | 12 | 3 |
| THEFT | 1 | 13 | 12 | 13 | 20 | 14 | 15 | 16 | 14 | 11 |
| Unique Occurrences | 11 | 25 | 40 | 45 | 50 | 47 | 56 | 56 | 59 | 43 |

Occurrences by Year of Occurrence Start Date / Month of Occurrence Start Date / Class Code & Description 15







YOU ASKED FOR THEM (Security Cameras)

*Residents & Ratepayers

"According to Police records there are an average of <u>2</u> burglaries per week in the Tokerau/Whatuwhiwhi area."

"NOW WE HAVE A PLAN, AND A PROJECT"

This will provide up to 16 security cameras throughout our area, linked to a central digital centre and monitored by the Kaitaia Police station.

The project would be delivered in 4 stages, each dependant on funds being available.

- Stage 1 Control centre and Infrastructure to the Kaitaia police station
 Camera's Matai Bay Rd, Inland Rd & Tokerau Beach Rd Intersection
- Stage 2 Camera's Inland Road
- Stage 3 Camera's Tokerau Beach Road & Melissa Place
- Stage 4 Camera's Doubtless Bay Drive

HELP US TO HELP YOU TO PROVIDE A SAFE AND SECURE ENVIRONMENT

PLEASE MAKE YOUR DONATION NOW TO: Tokerau Beach & Whatuwhiwhi Ratepayers Assoc - CCTV

Bank A/c: 12-3096-0082138-56

Ref: CCTV & Name

Email: cctvkarikari@gmail.com



YOU ASKED FOR THEM (Security Cameras)

*Residents & Ratepayers

According to Police records there are an average of <u>2</u> burglaries per week in the Tokerau/Whatuwhiwhi area.

"NOW WE HAVE A PLAN AND A PROJECT"

This will provide up to 16 security cameras throughout our area, linked to a central digital centre and monitored by the Kaitaia Police station.

The project would be delivered in 4 stages, each dependant on funds being available.

- Stage 1 Control centre and Infrastructure to the Kaitaia police station
 Camera's Matai Bay Rd, Inland Rd & Tokerau Beach Rd Intersection
- Stage 2 Camera's Inland Road
- Stage 3 Camera's Tokerau Beach Road & Melissa Place
- Stage 4 Camera's Doubtless Bay Drive
 HELP US TO HELP YOU TO PROVIDE A SAFE AND SECURE ENVIRONMENT!

PLEASE MAKE YOUR DONATION NOW TO: Tokerau Beach & Whatuwhiwhi Ratepayers Assoc - CCTV

Bank A/c: 12-3096-0082138-56 Ref: CCTV & Name Email:cctvkarikari@gmail.com



"DID YOU KNOW"

- The Karikari Peninsula has had 450 reported dishonesty occurrences in the last 4 years!
- · Burglary and theft made up 199 of these crimes.
- · That's an average of 2 burglaries and thefts per week, in our community.

"IT'S TIME TO DO SOMETHING ABOUT IT"

| Reported dishonesty occurrences in Karikari Peninsula | 2010 | 2011 | 2012 | 2013 | 2014 | 2015 | 2016 | 2017 | 2018 | 2019 |
|---|------|------|------|------|------|------|------|------|------|------|
| BURGLARY | 9 | 12 | 25 | 31 | 29 | 31 | 39 | 37 | 37 | 30 |
| CAR CONVERSION | 1 | 5 | 4 | 2 | 4 | 6 | 10 | 12 | 12 | 3 |
| THEFT | 1 | 13 | 12 | 13 | 20 | 14 | 15 | 16 | 14 | 11 |
| Unique Occurrences | 11 | 25 | 40 | 45 | 50 | 47 | 56 | 56 | 59 | 43 |
| | | | | | | | | | | |



"DID YOU KNOW"

- The Karikari Peninsula has had 450 reported dishonesty occurrences in the last 4 years!
- Burglary and theft made up 199 of these crimes.
- That's an average of 2 burglaries and thefts per week, in our community.

"IT'S TIME TO DO SOMETHING ABOUT IT"

| Reported dishonesty occurrences in Karikari Peninsula | 2010 | 2011 | 2012 | 2013 | 2014 | 2015 | 2016 | 2017 | 2018 | 2019 |
|---|------|------|------|------|------|------|------|------|------|------|
| BURGLARY | 9 | 12 | 25 | 31 | 29 | 31 | 39 | 37 | 37 | 30 |
| CAR CONVERSION | 1 | 5 | 4 | 2 | 4 | 6 | 10 | 12 | 12 | 3 |
| THEFT | 1 | 13 | 12 | 13 | 20 | 14 | 15 | 16 | 14 | 11 |
| Unique Occurrences | 11 | 25 | 40 | 45 | 50 | 47 | 56 | 56 | 59 | 43 |

| Γ | |
|---------|--|
| [[| |
| Γ | Tokerau Beach & Whatuwhiwhi Ratepayers Association – CCTV Project |
| Γ | Private Property Access Agreement |
| | The following party |
| | This is for the purpose of installing, operating and maintaining the following equipment required for the CCTV camera system in the area. |
| | Security Cameras Poles or Structures Power Supply Monitoring Equipment Other Items |
| | The equipment will remain the property of the Tokerau Beach & Whatuwhiwhi Ratepayers Association and it will be their responsibility to maintain and service. |
| Į. L | Either party has the right to terminate this Agreement, by providing 90 days' notice in writing. The Tokerau Beach & Whatuwhiwhi Ratepayers Association will be required to remove their equipment during that period. |
| | Signed Property owner: |
| L | Signed Tokerau Beach & Whatuwhiwhi Ratepayers Assoc: |
| L | Date: |
| L | |
| L | |



Privacy and CCTV

A guide to the Privacy Act for businesses, agencies and organisations



Tokerau and Whatuwhiwhi Ratepayers Association – CCTV Project team Numbers in Red = relate to our proposal.

| 1 | Deciding whether CCTV is right for you | |
|------|---|-------------|
| 1.1. | Clearly identify what you need CCTV for. This is your purpose for using CCTV. | 1 |
| 1.2. | Carefully consider whether CCTV will actually meet your needs. Identify: | |
| | - the existing problem you seek to address; | 2 |
| | - whether CCTV could address that problem and, if so, how; and | 3 |
| | - whether there are other alternative options available. | |
| 1.3. | Think about whether it would be useful to consult with people who will be affected talk to them. | . If so, |
| 1.4. | You should repeat the steps above when expanding existing CCTV systems, a regular intervals during the life of a CCTV system. | and at |
| 2 | Have a clear plan | |
| 2.1 | Develop a business plan for the CCTV system, setting out: | |
| | - the purpose of the system; | 1 |
| | - the outcome/s that you expect; | 3 |
| | - the type of technology and equipment that will be used; | |
| | - how the system will be operated; and | 4 |
| | - how privacy impacts will be minimised. | 4 |
| 2.2 | Where appropriate, consult with the community and other key stakeholders or business plan. | your 2 |
| 2.3 | Appoint a person to be responsible for the operation of the CCTV system. | 2 |
| 2.4 | Develop a clear policy on how images collected by CCTV will be handled. Make policy easily accessible (for example, on your website). | e this |
| 2.5 | Frain staff in your policies and procedures for the CCTV system. | 4 |
| 3 | Selecting and positioning cameras | |
| 3.1 | Choose equipment which will achieve the purpose of your system in the most p friendly way. | rivacy 4 |
| 3.2 | Where feasible, also use 'privacy enhancing technologies'. | |
| 3.3 | Position cameras in a way that will not intrude to an unreasonable extent on the p of individuals. | rivacy 4 |

2

| 4 | Make people aware of the CCTV | |
|-----|---|------------------------|
| 4.1 | Erect signs both near the CCTV cameras and at the perimeter of the CCTV systemage (before individuals enter the range of the cameras) to notify people that cameras operating. | em's eras 4 |
| 4.2 | The signs should make clear who owns and operates the CCTV system and the condetails of that agency (if this information is not already obvious). | tac 4 |
| 4.3 | Make sure there is a full privacy notice on your website, or in hard copy at your recept desk, to let the public know more about the operation of the CCTV cameras. If you installing a system with a major public impact (such as a local council scheme), notices in the media. | are |
| 4.4 | Ensure your staff can answer questions from the public about the system. | 5 |
| 5 | Collecting only necessary images | |
| 5.1 | Limit the hours that the CCTV cameras operate to times where it is necessary (such opening hours, or days and times during the week when crime peaks). | n as |
| 6 L | Jsing the CCTV images | |
| 6.1 | Take reasonable steps to check CCTV images are accurate, complete, relevant and misleading before you use them. | not |
| 6.2 | Only use or disclose the images you collect with CCTV cameras for the original purpous collected them. | ose |
| 6.3 | Do not publicly disclose images collected using CCTV unless you have the consenthe individual(s) shown in the footage or you have consulted the Police. | t of |
| 6.4 | Follow the policy you developed under guideline 2.4. | |
| 7 5 | Storage and retention of images | |
| 7.1 | Ensure that CCTV images are protected from loss and unauthorised access, u modification and disclosure. | ise, |
| 7.2 | Only keep CCTV images for a specified time. This time period must not be longer that necessary to achieve your purpose. | n is |
| 8 (| Controlling who can see the images | |
| 8.1 | Ensure that the control or monitoring room is only accessible by authorised s members. | |
| 8.2 | Establish procedures for individuals to access images of themselves captured by y CCTV cameras. | our |
| 8.3 | Establish procedures for when and how you disclose your CCTV images to the Police. | 5 |
| 8.4 | Keep a log of all accesses to CCTV images by external parties. | |
| 9 | Audit and evaluation | |
| 9.1 | Collect statistics about your CCTV system to allow you to assess its strengths a weaknesses. | TO STATE OF THE PARTY. |
| 9.2 | After a year of operation and at regular intervals afterwards, evaluate the operation the system to determine its effectiveness and continuing viability. | |
| 9.3 | Do regular audits of your equipment and procedures to ensure the system is operat | ing |

Item 7.6 - Attachment 2 - Page 39

9.4 Check that your staff or CCTV operators are complying with your policies, and retrain as required.
5

3

CCTV checklist for small businesses

This checklist is for small businesses that operate or intend to operate small CCTV systems of a low number of cameras. You should review the checklist regularly.

Before you start, you need to have identified a clear reason for having a CCTV system. This is your purpose – see Section 1 and Guideline 1.1 for more details.

| Purpose | | | | |
|--|--|--------------|----|------------------------|
| Relevant guidelines | Actions and practices | Date checked | Ву | Date of next review |
| Section 2 Guideline 2.3 | Responsibility: There is a named individual who is responsible for the operation of the system. | √ | | |
| Section 3 Guideline 3.1 | Equipment: You have chosen CCTV cameras and other equipment that are suitable for your purpose (outlined above) and they are operating properly. | V | | |
| Section 3 Guideline 3.3 | Unintrusive camera locations: The CCTV cameras are not located in places that intrude on the privacy of individuals (such as bathrooms, backyards, through windows etc). | 1 | | |
| Section 4 Guideline 4.2 and 4.3 Signage: There are visible signs showing that CCTV is in operation. Where it is not obvious who is responsible for the system, your name and contact details are displayed on the signs. | | 1 | | 10 |
| Section 5 Guideline 5.1 | Limits to time when cameras operate: CCTV cameras only operate when necessary, such as during opening hours or days and times of the week when crime peaks. | | | |
| Section 6 Guideline 6.2 | Use and disclosure of CCTV images: You only use or disclose CCTV footage for the purpose outlined above and not for any other reason. | 4 | | |
| Section 7 Guideline 7.1 | Security of CCTV images: Images are transmitted and stored securely. | 1 | | |
| Section 7 Guideline 7.2 | Limited retention periods: Recorded CCTV images are kept for a specified time. This time period must not be longer than is necessary to achieve your purpose outlined above. | V | | |
| Section 8 Guideline 8.2 | Access to CCTV images by individuals: Individuals can access CCTV images of themselves, but you also protect the privacy of others in the footage. | | | |
| Section 8 Guideline 8.4 | Log of access: You keep a log of who has accessed your CCTV footage, including access by individuals and the Police. | | | |
| Section 9 Guideline 9.3 | Regular review: You do regular checks to ensure the system is working properly. | 1/4 | | |





fb.me/buildingsafercommunities

11th November 2019

Tokerau Beach Ratepayers Association CCTV Monitoring

Attn: Julie Graydon & Evan Mackay

Re: CCTV Monitoring at Kaitaia Police Station

Total Security currently monitors the Kaitaia CCTV network which is housed at the Kaitaia Police station. The Tokerau Beach Ratepayers Association (TBRA) wish to have their cameras streamed direct to the station so that they too, can have their cameras monitored during the existing hours.

In order to do this the TBRA will need to;

- Have an unlimited internet connection which can allow the camera footage to be streamed to the KTA Police Station.
- Provide monitoring screens (TV screens) for which the cameras can be viewed on located at the KTA Police Station.
- 3) Contribute to camera monitoring for a fixed number of hours (5) per week at \$25.00 per hour. This is the direct cost of having an camera monitoring person and will contribute to increasing the overall hours of camera monitoring. This will be for an initial term of 12 months and to be reviewed annually.

Total Security will in return

- Provide a 10 week 'camera monitoring fee amnesty' until the TBRA have Stage One of the CCTV network install complete (ie 5 cameras installed).
- 2) Increase the number of hours the cameras are being monitored by 5 hours a week.
- 3) Provide monthly reports of any incidences of significance to the TBRA.
- 4) Report immediately any faults on cameras to service technician as indicated by TBRA.

Total Security will provide the same level of service to the Kaitaia community to the Tokerau Beach community to help reduce the level of unwanted behaviour within the area.

If you have any questions, please do not hesitate to contact me directly to discuss further.

Kind Regards

Angela Phillipps
Operations Manager

Total Security 021 229 5577

24/09/2019

Xtra Mail cctv

Re: RFS 3958982 - security cameras

Evan Mackagr <emackay@xtra.co.nz> To Governance Support

2/8/2019 14:03 🔲

▶ ® 1 attachment View Open in browser Download

Good afternoon

Thank you for your reply

The Karikari ratepayers association has reached the stage of developing a colv system for the area that now requires the assistance of FNDC in providing access to 10 existing streetlight poles to mount cameras

Once this has been finalised funding can then be applied for

Your assistance will be appreciated

Evan Mackay

CCTV sub committee convener

On 25 June 2019 at 16:43 Governance Support < Governance@fndc.govt.nz > wrote:

Hello Evan

Thank you for your enquiry regarding Security Cameras.

We would suggest the Ratepayers Association submit a funding application to the Te Hiku Community Board for their consideration of financial assistance. The other ward Community Boards in the district have been able to support local communities with CCTV cameras in their business areas, via the local community grant fund.

Information about the Local Community Grant Fund is available on our website -- the application form and deadline dates for applications are also on this page:

https://www.fndc.govt.nz/services/community/community-fund

If you would like to do this and have any questions or need assistance please don't hesitate to contact us. Our Community Development Advisor Aya Morris, who is based in Kaitaia would also be able to provide you with assistance.

Kind regards

Governance Support Team

Corporate Services, Far North District Council | 24-hour Contact Centre 0800 920 029

ddi +6494015231 | Governance@fndc.govt.nz

Websita | Facebook | Linkedin | Careera

https://webmail.xtra.co.nz/appsuite/#!!&app=io.ox/mail&folder=default0//xgzl6ieu%7C



Tokerau Beach Community CCTV

Quote No. 061019/1

6th October 2019

Dear Evan,

Re: PROPOSED INSTALLATION OF HI-DEFINITION IP CAMERAS

Thank you for your time when I came to see you regarding a CCTV System for the community. Below is our proposal as discussed split into stages for the installation.

The system proposed will be a Hikvision. This is the same system installed around the Kaltaia town and a system the Police should be familiar with. The Hikvision system allows black listing of vehicles number plates and will allow vehicles to be tracked easier if they are linked with a different system.

As discussed at this point the design of this system is based upon us installing to the street light posts at each location (except Bayview Services). If this cannot be done, we will have to look at separate posts at each location to install the Cameras. Also, this initial proposal is based that we have power at each location to run the equipment. Power points will be installed by a registered Electrician and will be separate to the below costs. As you were telling me with the infrastructure of the lighting around the area, I am not too sure how achievable this may be. If we do have to look at separate posts then Solar power can be an option but this will be quoted separately.

I have designed this system in a way that each proposed stage below has its own separate link back to the hall. This will involve a designed post located on the top of the hall with five wireless units installed to it. The idea of this is that if one of the links fails then not all the Cameras will stop working and a "bottle neck" is not created in the wireless network. Every piece of proposed equipment will be installed after a UPS backup battery so in the event of a mains fail the Cameras will still operate for an extended period. A cost not covered in this Quote would be a custom designed post for the roof of the Hall as at this stage we need to work out what items proposed would be installed.

Internet speeds will affect the streaming of the Cameras to Kaitaia Police Station but the connection will allow us and the Police to check and download footage.

EQUIPMENT FEATURES

This system ensures at least 30 days recording dependent on frame and quality settings (with an 10TB Hard Drive). This may be extended by adding additional hard drives.

Camera footage can be viewed locally or remotely while still recording. The equipment we propose to install will be Uniview.

Remote viewing will require a connection to an internet system with the owner's permission. The remote client software for installation on a mobile device via an app or internet explorer is included.

Footage can be downloaded to a USB Memory stick.

The system will auto restart after any power failure and continue to record.

Cameras

The recommended Megapixel cameras were tested for the New Zealand environment and ensure high quality images are provided for the client.

Northland CCTV Limited

P.O. Box 544, Kerikeri, 0245 Northland

Phone 09 407 8788 Web www.northlandcctv.co.nz E-mail info@northlandcctv.co.nz



Tokerau Beach Community CCTV

Quote No. 061019/1

6th October 2019

Cabling

Cat 5/6 Cable will be used to create a network for the cameras.

Commissioning

The entire surveillance system will be commissioned to your satisfaction prior to sign off.

Training

A brief training session is provided when the installation is complete. This is designed to give you a working knowledge of the system and how to retrieve footage along with the following:

- Search Control
- Remote Control
- · How to view multiple cameras on a single screen
- Play back functions
- How to save images and videos
- How to ensure unauthorised access with password administration control

Support / Maintenance

A full system analysis will take place soon after commissioning to "fine tune" the digital systems motion detection and to check hard drive capacity. This may be done remotely if connected to the internet. Labour is covered under warranty for on-site after support for a period of three months after installation.

The equipment comes with a three-year warranty from the date of installation but does not cover outside interference such as power spikes or physical damage to the equipment.

System maintenance is essential for CCTV applications and we carry out an annual service on the equipment as part of this contract. This is charged separately at \$75.00 per hour + GST.

It is highly recommended that this service and maintenance contract be completed, particularly in the case for equipment outdoors or in harsh environments.

Abbreviation Meanings

P.O.E (Power Over Ethernet) means power can run down the cable and power the camera of a device that supports P.O.E.

NVR (Network Video Recorder) is the device the cameras talk back to and which holds all your recordings.

MP (Mega Pixels) are the number of dots that make up the image being recorded.

VP Vandal Proof

Northland CCTV Limited

P.O. Box 544, Kerikeri, 0245 Northland

Phone 09 407 8788 Web www.northlandcctv.co.nz E-mail info@northlandcctv.co.nz



Tokerau Beach Community CCTV

Quote No. 061019/1

6th October 2019

Stage 1- Community Hall and Cameras by Bayview Services

As discussed, we will locate the main recording unit in the Community Hall where we have an Internet connection to allow remote viewing of the Cameras by the Police. Along with the Recorder we propose to install a Monitor which will allow local viewing of the Cameras. From here a wireless antenna will be installed on the roof of the Hall which will give a connection to the pole by the gas Station.

At the Gas Station we will require a local Power Point on the pole. This is at a separate cost to below and works must be carried out by a registered Electrician. On this pole we propose to install five Cameras. Two of these will be ANPR (Number Plate Cameras) which will view number plates of vehicles coming through Inland Road and Matai Bay Road day and night. As these Cameras are positioned to only capture the width of the road along with the two ANPR Cameras we propose to install three general view Cameras to give a full field of view around the pole to get descriptions of vehicles and people traffic. A UPS battery backup will be installed to keep the Cameras operational for a period in the event of a power failure.

Quotation on Investment for installation of specified equipment

| | A 10 010 00 · |
|--|---------------|
| 1 x Installation, cabling and materials | \$ 1,750.00 |
| 1 x Access Equipment hire | \$ 350.00 |
| 1 x 16 Port POE Switch | \$ 550.00 |
| 1 x Access Equipment hire | \$ 350.00 |
| 1 x Stainless Steel Enclosure for Post | \$ 750.00 |
| 3 x Post Mounts for Cameras | \$ 300.00 |
| 3 x 6MP 2.8mm IP Dome Cameras | \$ 1,200.00 |
| 2 x ANPR Cameras | \$ 2,500.00 |
| 1 x Wireless Link pair with Stays | \$ 450.00 |
| 2 x UPS Back up Batteries | \$ 320.00 |
| 1 x 32" Monitor with Wall Mount Bracket | \$ 570.00 |
| 1 x 32 Channel NVR with 10 TB Hard Drive | \$ 2,950.00 |
| | |

\$ 12,040.00 + GST

The cost of this stage includes the infrastructure to allow the following stages to be completed. This cost can be reduced if the following stages are not to go ahead with.

Stage 2- Community Hall to Inland Road- Reel Rods

As per our discussion when I met with you we will have to upgrade the Wireless units as the distance is more significant now than the first proposed location. As discussed there is possible power available at the location and we will have to have a second link talking up to the House to have a line of site to the Community Hall.

Northland CCTV Limited

P.O. Box 544, Kerikeri, 0245 Northland

Phone 09 407 8788 Web www.northlandcctv.co.nz E-mail info@northlandcctv.co.nz



Tokerau Beach Community CCTV

Quote No. 061019/1

6th October 2019

As discussed, the biggest question for this location will be if the Cameras can be installed to the lighting post. As with previous installation of ours when we have installed on a street light post no holes are drilled and we use a stainless banding to attached the Cameras to the pole. The cost below does not include the supply and installation of a post

The ANPR Cameras will again look down both lanes of the main road with three general view Cameras giving a full view around the post.

Quotation on Investment for installation of specified equipment

| 1 x Wireless Air Fibre link with back haul | \$ 3,250.00 | |
|--|-------------|--|
| 1 x Wireless Link from Post to House | \$ 450.00 | |
| 1 x Stainless Steel Enclosure for Post | \$ 750.00 | |
| 1 x Access Equipment hire | \$ 350.00 | |
| 2 x ANPR Cameras | \$ 2,500.00 | |
| 3 x 6MP 2.8mm IP Dome Cameras | \$ 1,200.00 | |
| 1 x 4/8 Port POE Switch | \$ 140.00 | |
| 1 x UPS Back up Batteries | \$ 160.00 | |
| 1 x Installation, cabling and materials | \$ 1,750.00 | |
| | | |

\$ 10,550.00 + GST

Stage 3- North access to beach to middle access to beach

Again, as like stage two this cost is based we can install the equipment to the lighting post at this point. If not additional posts and power points will be required.

With number plates being capture at the two main point in and out from the area on the main roads we propose only general view Cameras will be required to give descriptions of vehicles and people traffic. Then other cameras can be used to track back and find number plates.

Quotation on Investment for installation of specified equipment

| 1 x Wireless Link back haul pair with stays | \$ 1,650.00 |
|---|-------------|
| 1 x Wireless Link pair with Stays | \$ 450.00 |
| 3 x 6MP 2.8mm IP Dome Cameras | \$ 1,200.00 |
| 2 x UPS Back up Batteries | \$ 320.00 |
| 2 x Stainless Steel Enclosure for Post | \$ 1,500.00 |
| 2 x 4/8 Port POE Switch | \$ 280.00 |
| 1 x Access Equipment hire | \$ 350.00 |

Northland CCTV Limited

P.O. Box 544, Kerikeri, 0245 Northland

Phone 09 407 8788 Web www.northlandcctv.co.nz E-mail info@northlandcctv.co.nz



Tokerau Beach Community CCTV

Quote No. 061019/1

6th October 2019

1 x Installation, cabling and materials

\$ 1,350.00

\$ 7,100.00 + GST

Stage 4- South beach access to Melissa Road

Again, as like stage two this cost is based that we can install the equipment to the lighting post at this point. If not additional posts and power points will be required.

With the vegetation and the dip where this post is located, we may require a second link to a post further down Simon Urlich Road to allow a straight line of view back to the Community Hall.

Quotation on Investment for installation of specified equipment

| 1 x Wireless Link back haul pair with stays | \$ 1,650.00 |
|---|-------------------|
| 1 x Wireless Link pair with Stays | \$ 450.00 |
| 1 x 6MP 2.8mm IP Dome Cameras | \$ 400.00 |
| 2 x UPS Back up Batteries | \$ 320.00 |
| 2 x Stainless Steel Enclosure for Post | \$ 1,500.00 |
| 1 x Access Equipment hire | \$ 350.00 |
| 2 x 4/8 Port POE Switch | \$ 280.00 |
| 1 x Installation, cabling and materials | \$ 1,350.00 |
| | \$ 6,300.00 + GST |

Stage 5- Community Hall to Doubtless Bay Drive

Again, as like stage two this cost is based that we can install the equipment to the lighting post at this point. If not additional posts and power points will be required.

Two general view Cameras proposed to cover vehicle and pedestrian traffic coming through down to beach.

Quotation on Investment for installation of specified equipment

| 1 x Wireless Link pair with Stays | \$ 450.00 |
|--|-----------|
| 2 x 6MP 2.8mm IP Dome Cameras | \$ 800.00 |
| 1 x UPS Back up Batteries | \$ 160.00 |
| 1 x Stainless Steel Enclosure for Post | \$ 750.00 |
| 1 x Access Equipment hire | \$ 350.00 |
| 1 x 4/8 Port POE Switch | \$ 140.00 |

Northland CCTV Limited

P.O. Box 544, Kerikeri, 0245 Northland

Phone 09 407 8788 Web www.northlandcctv.co.nz E-mail info@northlandcctv.co.nz



1 x Installation, cabling and materials

Tokerau Beach Community CCTV

Quote No. 061019/1

6th October 2019

\$ 950.00

\$ 3,600.00 + GST

All equipment supplies by Northland CCTV Limited comes with a three-year warranty.

Each stage has been priced for individual installation. If stages are to be action at the same time labour costs and access equipment costs will be reduced.

Payment Terms

- 1. A signed order is required prior to Northland CCTV Limited ordering the equipment.
- A 50% advance payment is required with balance being paid on completion of the installation within 7 days.
- 3. Account ASB Account No. 12 3091 0232766 00 please use quote number as reference.

The camera system will be set up to view on your mobile device/s subject to the property having broadband and a spare port on the router. Disclaimer: Remote Access monitoring using the free remote software application may be inhibited by the upload speed of your internet provider, mobile data provider or the smart phone. While we do our utmost to help, this may be outside our control and any of the foregoing is not accepted for non-payment of your account.

I believe that we have recommended a good quality product to ensure total satisfaction for this installation and look forward to talking to you soon. If you have any questions please feel free to give me a call.

Yours sincerely

Matthew Pickles

Mobile 027 778 4448

Please circle your order item:

This is a 30 Day Quote

E & O.E.

Order confirmation date.....

Authorise Signature.....

Northland CCTV Limited
P.O. Box 544, Kerikeri, 0245 Northland
Phone 09 407 8788 Web www.northlandcctv.co.nz E-mail info@northlandcctv.co.nz

Minutes of the Tokerau Beach and Whatuwhiwhi Residents and Ratepayers Association held at 7pm, on 19th February, 2018 at Karikari Community Hall PRESENT: Brian Page, Tony Gillespie, Leena Taylor, Roy and Kath Scahill, Robin Billington, Anne Coutts, Lawrie Atkinson (Community Board), Sharon Reive, Sarah Wihongi (Police), Nick Walsh, Ursula Hoffler, Diane Dunn, John Carter (Mayor), Brian Mulcahy, Adele Gardener (Community Board), Jeff Philips (Police), Brett Walford (Police), Wai and Warren Fraser, Troy Kernot, Barry Kernot, Ngaire McClure, Viv Panther, Chris Mann, Liz Summerville, John Rule, Julie Graydon, Fleur and Gavin Comer, Andy Rule, Karen Urlich, Ray Stuart, Barbara Gibson, John and Fae Malamatenios, Malcolm Clark, Debbie Flutey, Brian and Audrey Mulcahy. APOLOGIES: Mary Watkins, Gary Butt, Glen Mitchell, Glen Summerville. MINUTES: THAT the Minutes of the meeting of 20th November, 2017, Chaired by Brian Page, are confirmed as read, a true and correct record. (Leena, Tony) Matters arising: (to be discussed after main business if time). None arising. CORRESPONDENCE: Inwards Correspondence: Date From Subject 20.11.17 Ian Burke Tracks etc 12.1.18 Sustainable Funding Workshop Aya Morris Melissa Wood (FNDC) 30.1.18 Project Report Diane MacKay 19.2.18 Street lights Outwards Correspondence: Date To Subject 21.1.18 **FNDC** Project Report (Luncheon) 7.2.18 Melissa Wood (FNDC) Project Report 2.18 Members Minutes and Agenda 1

Inwards correspondence be accepted and the Outwards Correspondence be approved. Tony)

(Leena,

FINANCIAL REPORT: in her absence Mary has sent us the following information:

Society cheque acct:

Opening balance:

1st Feb 2018

\$651.28

Income: Nil

Expenditure:

5th Feb 2018

\$174.80 - wood to fix bus stop

Closing balance:

\$476.48

Savings account:

\$2,898.01

Accounts for payment: Nil

In Mary's absence I move THAT the Financial Report be accepted and accounts passed for payment. (Leena, Tony)

GENERAL BUSINESS

The recent spate of burglaries on the Peninsula: Brian Page welcomed guests His Worship the Mayor John Carter, Acting Senior Sergeant Sarah Wihongi, Sergeant Jeffrey Phillips and Constable Brett Walford, and representatives from the Community Board; Adele Gardener and Lawrie Atkinson.

Discussion followed, led by Ms Wihongi, to consider possible solutions that the community would find acceptable to help deter burglaries from occurring.

Acting Senior Sergeant Sarah Wihongi has been in charge of the Kaitaia Police Station for last 18 months - she has come here this evening to work with us regarding the spate of burglaries that we have been experiencing. She acknowledged the police don't have all the solutions - and wants to see what ideas the community has. Lighting areas where there are problems helps to solve this. She said that Diane Mackay's letter (read out earlier) is a good start. Police and Council can look at areas where lighting can improve safety.

She also said that we need to move towards a plan for the next holiday season.

Sgt Jeff Philips: he has been based in Kaltaia for five years (previously Auckland). He said there have been major problems in Kaltaia with lots of different challenges; burglaries, stolen cars, kids out

2

causing problems late at night. He was part of the team that brought the business community together and they now have 158 cameras going 24/7. They are monitored five days by paid staff and two days by volunteers. This has seen a 50-60% reduction in crime in the area. They have found that the problem kids are tending to stay home - families are taking more responsibility for their children's whereabouts.

These 158 cameras are supported by 8 screens - the system could extend up to 256 cameras.

For the Tokerau Beach area he recommends a small system -possibly up to 32 cameras. These would need a base in the middle of the area (he displayed this on a white board) that can hold the monitor. He suggested that it would cost about \$8-10,000 to initially set-up and for each point \$500 plus the camera. He said there would be remote access, with firewall, for administrator (Police vetted). It was not required to have someone at the monitor 24/7.

This would have to be a user pays system - same as In other areas.

The police said they find it tends to be holiday homes targeted by burglars and due to delay in reporting (when the owner arrives at the bach) it can be difficult to know when it has happened.

Questions from the floor included:

Could cameras go further out from the targeted area? If the sector is on a high point it can see areas.

Preferred user of camera? Needs a community group that will work on it together - every town is different so we need to work out what works for us. We would need to set up a group to develop it. They would then set up a bank account and begin to develop the infrastructure.

Many burglaries take place from the beach and in bad weather. \$1600 camera to cope with those conditions.

John Rule explained his position: he keen to take responsibility in starting a group. It was agreed that contacts from this evening would go to him and he would send out information. He would like to hear from anyone who would like to get involved and begin to get a committee together. Cameras will vary in price - depend on what they are doing. He would like to put in a system that can handle 32 cameras and use good quality - and go from there. He will liaise with FNDC re letter to the community.

Neighbourhood Support: not always suitable for bach owners.

How does this system prevent burglaries? People learn about them - when cameras start catching them the word goes out in the 'crims' community.

A small system could work well with the 'in and out' setting. Start small and then see how that works - develop from there.

Beach front properties could be willing to put up a camera.

Query about the cameras in Kaitaia; Just two cameras in over 2 ½ years have been broken in town.

3

Are cameras dependent on street lights? Some will be - also need to consider trees, on and off ramps to beach,

Motion sensors on cameras - could link LED lighting? Yes.

Const. Brett Walford: Mangonui police: in 2015-16 set out a letter to all ratepayers in that area inviting them to talk about burglaries. He is happy to pass on a copy of this. It is also on their webpage. He said that burglars often target specific items - in and out.

Timers for lights help. Swap around from time to time. Eyes and ears from the locals vital.

The Police also appreciate information from the community. Anything suspicious ring 111. Put it out there on Social Media. Police unable to do this but community can. Use our local Facebook pages.

Mayor John Carter said that information could go out with the next Rates Demand to ratepayers on the Karikari Peninsula informing them of the camera project.

Adele Gardener: this is do-able; some funding could be available from a range of organisations including the Community Board. She would be happy to give advice about this.

Bigger police presence possible?

In Ahipara they have been doing lots of work (as a trial) to prevent 'bad behaviour' - e.g. speed humps, Police out there for three weeks over Christmas, (helped by a koha for accommodation from the community), he spoke to lots of people, which resulted in a big reduction in call-outs. Working with parents and kids who were 'culprits'. Didn't get less bikes, but better behaviour with them. They are trying to increase the time-frame next year, and continue to work on the issues - more speed bumps (smaller ones), considering a portion of vehicle free beach.

It is difficult to keep police in one area as they will get called away on other jobs. When police are out doing patrols they factor in some time to drive around Karikari Peninsula several times a week. Often pop out and speak to people who are out and about the place.

Lawrie: beach wardens. Spoke about the loss of these. This year even without the wardens there was a big improvement in beach behaviour. He said the Residents and Ratepayers Association need to work on this further for next year.

John Carter: we would like to replicate Ahipara out here and other beaches, and keep working with communication - police talking to visitors - reminding them of desired behaviour. We can see it worked at Ahipara so let's get it happening elsewhere. It comes down to what the community does as to what happens officially.

Brian Page: we need to know there will be increased police presence to back up beach wardens etc.

Anne Coutts: concerned when emergencies occur and there is a time delay.

Sarah: Do consider making a complaint if unhappy with service. This is why they are here tonight-want to be part of the answer.

In Ahipara the community put signage up - did it all themselves.

4

| per. | | | | ì | | |
|------|--|---|---|--|--|--|
| | . * | | | | | |
| | ¥ | | | | | |
| | | In Houhora a camera has already solved one crime. | | | | |
| pro | | When calling 111 - ask for an event number. | | | | |
| - | 0800 555 111 Crimestoppers - to give confidential information about a crime. They give a case number/event number. | | | | | |
| | | Mangonui Police: 09 408 2060 | | | | |
| | | *555 traffic issues - give registration number - direction of identifies the driver as often a passenger will swap seats | | | | |
| | | Adele: public meeting in Ahipara; looking at making char consultation needed - safe zone where no vehicles are of progress of this. | | | | |
| Į. | E area | Comment: need beach access for boats, need respect for | each other, speed restrictions important. | | | |
| | 1 | Brian thanked guests for their advice and suggestions. | | | | |
| | | Community Board Member's Report: deferred until nex | t meeting | Merrine | | |
| | | Matters arising from previous minutes: deferred until next meeting | | | | |
| F | | Additional general business: | | | | |
| l | | Condolences to the family of Ray Gedye. A card was presented for people to write a word of condolence in. | | | | |
| | 0 | 2. Roy Scahill: corner of Simon Urlich and Inland Rd needs to be tidied up. | | | | |
| | | Meeting closed at 8.30pm | | | | |
| | | Next Committee Meeting: 19th March 2018 (AGM). | | A | | |
| | | | | | | |
| 1 | | Prepared by: | Confirmed by: | | | |
| L | | Leena Taylor | | | | |
| 1 | | Secretary | Chairperson | A Part of the Part | | |
| L | | Date: | Date: | The state of the s | | |
| L | | | | | | |
| 1 | | | . 5 | The state of the s | | |
| | | | | 100 | | |
| 1 | | | | , | | |
| 1 | | | | | | |